



Impervious Cover Assessment for Red Bank Borough, Monmouth County, New Jersey

Prepared for Red Bank Borough by the Rutgers Cooperative Extension Water Resources Program

December 1, 2017

Table of Contents

Introduction	1
Impervious Cover Analysis	4
Elimination of Impervious Surfaces.	12
Pervious Pavement	14
Impervious Cover Disconnection Practices	14
Examples of Opportunities.	17
Conclusions	17
References.	18

Appendix A: Concept Plans and Detailed Green Infrastructure Information Sheets

Introduction

Pervious and impervious are terms that are used to describe the ability or inability of water to flow through a surface. When rainfall hits a surface, it can soak into the surface or flow off the surface. Pervious surfaces are those which allow stormwater to readily soak into the soil and recharge groundwater. When rainfall drains from a surface, it is called "stormwater" runoff (Figure 1). An impervious surface can be any material that has been placed over soil that prevents water from soaking into the ground. Impervious surfaces include paved roadways, parking lots, sidewalks, and rooftops. As impervious areas increase, so does the volume of stormwater runoff.



Figure 1: Stormwater draining from a parking lot

New Jersey has many problems due to stormwater runoff, including:

- <u>Pollution</u>: According to the 2010 New Jersey Water Quality Assessment Report, 90% of the assessed waters in New Jersey are impaired, with urban-related stormwater runoff listed as the most probable source of impairment (USEPA, 2013). As stormwater flows over the ground, it picks up pollutants including animal waste, excess fertilizers, pesticides, and other toxic substances. These pollutants are then able to enter waterways.
- <u>Flooding</u>: Over the past decade, the state has seen an increase in flooding. Communities around the state have been affected by these floods. The amount of damage caused has also increased greatly with this trend, costing billions of dollars over this time span.

 <u>Erosion</u>: Increased stormwater runoff causes an increase in the velocity of flows in our waterways. The increased velocity after storm events erodes stream banks and shorelines, degrading water quality. This erosion can damage local roads and bridges and cause harm to wildlife.

The primary cause of the pollution, flooding, and erosion problems is the quantity of impervious surfaces draining directly to local waterways. New Jersey is one of the most developed states in the country. Currently, the state has the highest percent of impervious cover in the country at 12.1% of its total area (Nowak & Greenfield, 2012). Many of these impervious surfaces are directly connected to local waterways (i.e., every drop of rain that lands on these impervious surfaces ends up in a local river, lake, or bay without any chance of being treated or soaking into the ground). To repair our waterways, reduce flooding, and stop erosion, stormwater runoff from impervious surfaces has to be better managed. Surfaces need to be disconnected with green infrastructure to prevent stormwater runoff from flowing directly into New Jersey's waterways. Disconnection redirects runoff from paving and rooftops to pervious areas in the landscape.

Green infrastructure is an approach to stormwater management that is cost-effective, sustainable, and environmentally friendly. Green infrastructure projects capture, filter, absorb, and reuse stormwater to maintain or mimic natural systems and to treat runoff as a resource. As a general principal, green infrastructure practices use soil and vegetation to recycle stormwater runoff through infiltration and evapotranspiration. When used as components of a stormwater management system, green infrastructure practices such as bioretention, green roofs, porous pavement, rain gardens, and vegetated swales can produce a variety of environmental benefits. In addition to effectively retaining and infiltrating rainfall, these technologies can simultaneously help filter air pollutants, reduce energy demands, mitigate urban heat islands, and sequester carbon while also providing communities with aesthetic and natural resource benefits (USEPA, 2013).

The first step to reducing the impacts from impervious surfaces is to conduct an impervious cover assessment. This assessment can be completed on different scales: individual lot, municipality, or watershed. Impervious surfaces need to be identified for stormwater management. Once impervious surfaces have been identified, there are three steps to better manage these surfaces.

- 1. *Eliminate surfaces that are not necessary.* For example, a paved courtyard at a public school could be converted to a grassed area.
- 2. **Reduce or convert impervious surfaces.** There may be surfaces that are required to be hardened, such as roadways or parking lots, but could be made smaller and still be functional. A parking lot that has two-way car ways could be converted to one-way car ways. There also are permeable paving materials such as porous asphalt, pervious concrete, or permeable paving stones that could be substituted for impermeable paving materials (Figure 2).
- 3. *Disconnect impervious surfaces from flowing directly to local waterways.* There are many ways to capture, treat, and infiltrate stormwater runoff from impervious surfaces. Opportunities may exist to reuse this captured water.



Figure 2: Rapid infiltration of water through porous pavement is demonstrated at the USEPA Edison New Jersey test site

Red Bank Borough Impervious Cover Analysis

Located in Monmouth County in central New Jersey, Red Bank Borough covers approximately 2.2 square miles. Figures 3 and 4 illustrate that Red Bank Borough is dominated by urban land uses. A total of 76.1% of the municipality's land use is classified as urban. Of the urban land in Red Bank Borough, high density residential is the dominant land use (Figure 5).

The literature suggests a link between impervious cover and stream ecosystem impairment starting at approximately 10% impervious surface cover (Schueler, 1994; Arnold and Gibbons, 1996; May et al., 1997). Impervious cover may be linked to the quality of lakes, reservoirs, estuaries, and aquifers (Caraco et al., 1998), and the amount of impervious cover in a watershed can be used to project the current and future quality of streams. Based on the scientific literature, Caraco et al. (1998) classified urbanizing streams into the following three categories: sensitive streams, impacted streams, and non-supporting streams. Sensitive steams typically have a watershed impervious surface cover from 0-10%. Impacted streams have a watershed impervious cover ranging from 11-25% and typically show clear signs of degradation from urbanization. Non-supporting streams have a watershed impervious cover of greater than 25%; at this high level of impervious cover, streams are simply conduits for stormwater flow and no longer support a diverse stream community.

The New Jersey Department of Environmental Protection's (NJDEP) 2012 land use/land cover geographical information system (GIS) data layer categorizes Red Bank Borough into many unique land use areas, assigning a percent impervious cover for each delineated area. These impervious cover values were used to estimate the impervious coverage for Red Bank Borough. Based upon the 2012 NJDEP land use/land cover data, approximately 52.4% of Red Bank Borough has impervious cover. This level of impervious cover suggests that the streams in Red Bank Borough are likely non-supporting streams.

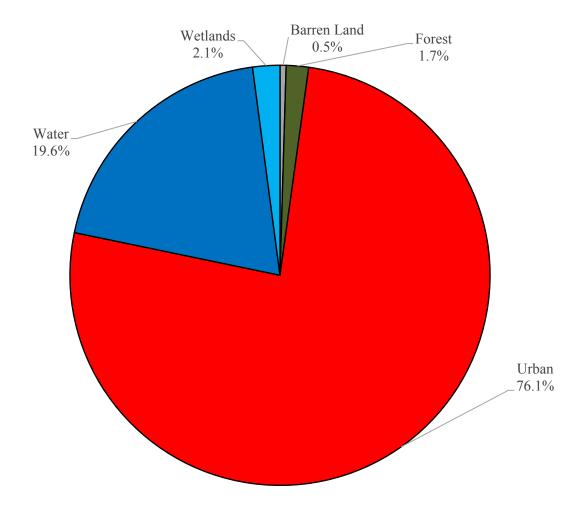


Figure 3: Pie chart illustrating the land use in Red Bank Borough

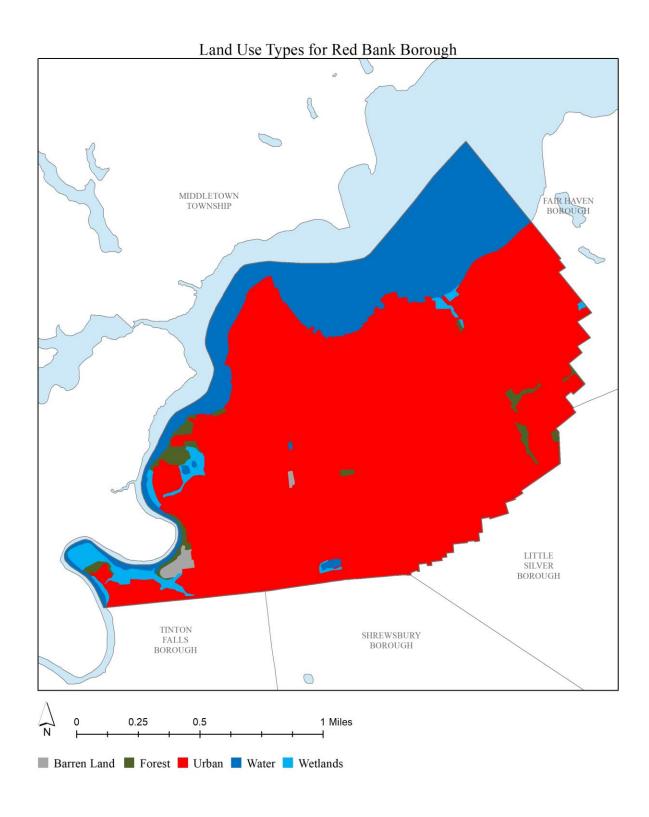


Figure 4: Map illustrating the land use in Red Bank Borough

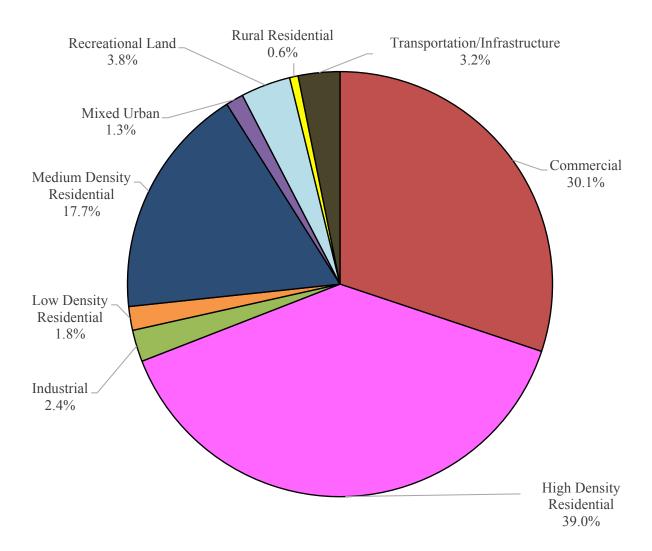


Figure 5: Pie chart illustrating the various types of urban land use in Red Bank Borough

Water resources are typically managed on a watershed/subwatershed basis; therefore an impervious cover analysis was performed for each subwatershed within Red Bank Borough (Table 1 and Figure 6). On a subwatershed basis, impervious cover ranges from 43.9% in the Poricy Brook subwatershed to 57.8% in the Navesink River subwatershed. Evaluating impervious cover on a subwatershed basis allows the municipality to focus impervious cover reduction or disconnection efforts in the subwatersheds where frequent flooding occurs.

In developed landscapes, stormwater runoff from parking lots, driveways, sidewalks, and rooftops flows to drainage pipes that feed the sewer system. The cumulative effect of these impervious surfaces and thousands of connected downspouts reduces the amount of water that can infiltrate into soils and greatly increases the volume and rate of runoff that flows to waterways. Stormwater runoff volumes (specific to Red Bank Borough, Monmouth County) associated with impervious surfaces were calculated for the following storms: the New Jersey water quality design storm of 1.25 inches of rain, an annual rainfall of 44 inches, the 2-year design storm (3.4 inches of rain), the 10-year design storm (5.2 inches of rain), and the 100-year design storm (8.9 inches of rain). These runoff volumes are summarized in Table 2. A substantial amount of rainwater drains from impervious surfaces in Red Bank Borough. For example, if the stormwater runoff from one water quality storm (1.25 inches of rain) in the Navesink River subwatershed was harvested and purified, it could supply water to 112 homes for one year¹.

_

¹ Assuming 300 gallons per day per home

Table 1: Impervious cover analysis by subwatershed for Red Bank Borough

Subwatanahad	Total A	rea	Land Use Area		Water Area		Impervious Cover		
Subwatershed	(ac)	(mi ²)	(ac)	(mi ²)	(ac)	(mi ²)	(ac)	(mi ²)	(%)
Poricy Brook	322.0	0.50	280.7	0.44	41.3	0.06	123.3	0.19	43.9%
Navesink River	716.3	1.12	487.5	0.76	228.8	0.36	281.6	0.44	57.8%
Little Silver Creek	344.3	0.54	342.7	0.54	1.5	0.00	177.4	0.28	51.7%
Total	1,382.6	2.16	1,111.0	1.74	271.6	0.42	582.2	0.91	52.4%

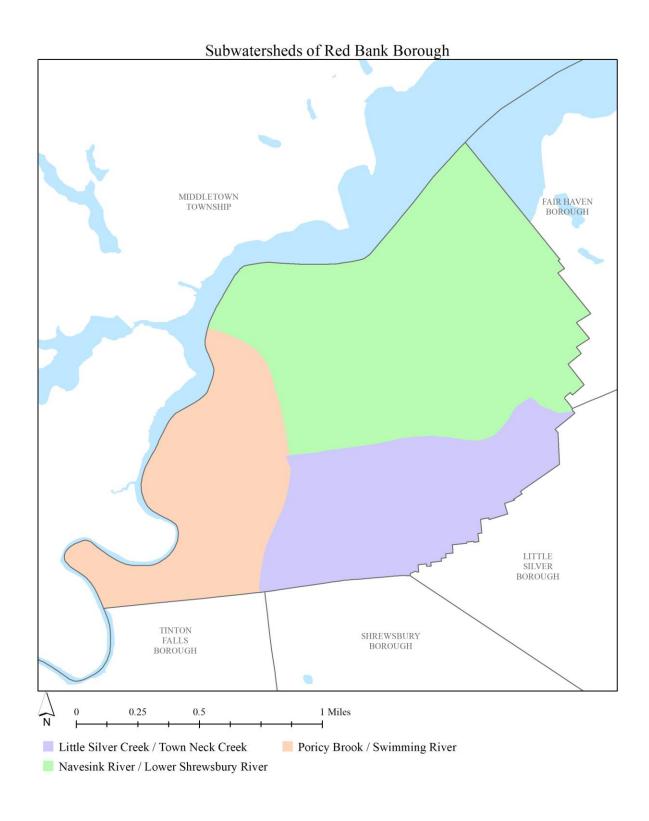


Figure 6: Map of the subwatersheds in Red Bank Borough

Table 2: Stormwater runoff volumes from impervious surfaces by subwatershed in Red Bank Borough

Subwatershed	Total Runoff Volume for the 1.25" NJ Water Quality Storm (Mgal)	Total Runoff Volume for the NJ Annual Rainfall of 44" (Mgal)	Total Runoff Volume for the 2-Year Design Storm (3.4") (Mgal)	Total Runoff Volume for the 10-Year Design Storm (5.2") (Mgal)	Total Runoff Volume for the 100-Year Design Storm (8.9") (Mgal)
Poricy Brook	8.9	312.0	24.1	36.9	63.1
Navesink River	12.3	431.5	33.3	51.0	87.3
Little Silver Creek	12.9	453.5	35.0	53.6	91.7
Total	34.0	1,197.0	92.5	141.5	242.1

The next step is to set a reduction goal for impervious area in each subwatershed. Based upon the Rutgers Cooperative Extension (RCE) Water Resources Program's experience, a 10% reduction would be a reasonably achievable reduction for these subwatersheds in Red Bank Borough. While it may be difficult to eliminate paved areas or replace paved areas with permeable pavement, it is relatively easy to identify impervious surfaces that can be disconnected using green infrastructure practices. For all practical purposes, disconnecting an impervious surface from a storm sewer system or a water body is an "impervious area reduction." The RCE Water Resources Program recommends that all green infrastructure practices that are installed to disconnect impervious surfaces should be designed for the 2-year design storm (3.4 inches of rain over 24-hours). Although this results in management practices that are slightly over-designed by NJDEP standards, which require systems to be designed for the New Jersey water quality storm (1.25 inches of rain over 2-hours), these systems will be able to handle the increase in storm intensities that are expected to occur due to climate change. By designing these management practices for the 2-year design storm, these practices will be able to manage 95% of the annual rainfall volume. The recommended annual reductions in runoff volumes are shown in Table 3.

As previously mentioned, once impervious surfaces have been identified, the next steps for managing impervious surfaces are to 1) eliminate surfaces that are not necessary, 2) reduce or convert impervious surfaces to pervious surfaces, and 3) disconnect impervious surfaces from flowing directly to local waterways.

Elimination of Impervious Surfaces

One method to reduce impervious cover is to "depave." Depaving is the act of removing paved impervious surfaces and replacing them with pervious soil and vegetation that will allow for the infiltration of rainwater. Depaving leads to the re-creation of natural space that will help reduce flooding, increase wildlife habitat, and positively enhance water quality as well as beautify neighborhoods. Depaving also can bring communities together around a shared vision to work together to reconnect their neighborhood to the natural environment.

Table 3: Impervious cover reductions by subwatershed in Red Bank Borough

Subwatershed	Recommended Impervious Area Reduction (10%) (ac)	Annual Runoff Volume Reduction ² (MGal)
Poricy Brook	26.1	29.6
Navesink River	36.1	41.0
Little Silver Creek	38.0	43.1
Total	100.2	113.7

capture 95% of the annual rainfall of 44 inches.


² Annual Runoff Volume Reduction =

Acres of IC x 43,560 ft²/ac x 44 in x (1 ft/12 in) x 0.95 x (7.48 gal/ft³) x (1 MGal/1,000,000 gal) All BMPs should be designed to capture the first 3.4 inches of rain from each storm. This would allow the BMP to

Pervious Pavement

There are four different types of permeable pavement systems that are commonly being used throughout the country to reduce the environmental impacts from impervious surfaces. These surfaces include pervious concrete, porous asphalt, interlocking concrete pavers, and grid pavers.

"Permeable pavement is a stormwater drainage system that allows rainwater and runoff to move through the pavement's surface to a storage layer below, with the water eventually seeping into the underlying soil. Permeable pavement is beneficial to the environment because it can reduce stormwater volume, treat stormwater water quality, replenish the groundwater supply, and lower air temperatures on hot days (Rowe, 2012)."



Permeable surfaces: (A) pervious concrete, (B) porous asphalt, (C) interlocking concrete pavers, (D) grid pavers (Rowe, 2012)

Pervious concrete and porous asphalt are the most common of the permeable surfaces. They are similar to regular concrete and asphalt but without the fine materials. This allows water to quickly pass through the material into an underlying layered system of stone that holds the water, allowing it to infiltrate into the underlying uncompacted soil.

Impervious Cover Disconnection Practices

By redirecting runoff from paving and rooftops to pervious areas in the landscape, the amount of directly connected impervious area in a drainage area can be greatly reduced. There are many cost-effective ways to disconnect impervious surfaces from local waterways.

- <u>Simple Disconnection</u>: This is the easiest and least costly method to reduce stormwater runoff for smaller storm events. Instead of piping rooftop runoff to the street where it enters the catch basin and is piped to the river, the rooftop runoff is released onto a grassed area to allow the water to be filtered by the grass and soak into the ground. A healthy lawn typically can absorb the first one to two inches of stormwater runoff from a rooftop. Simple disconnection also can be used to manage stormwater runoff from paved areas. Designing a parking lot or driveway to drain onto a grassed area, instead of the street, can dramatically reduce pollution and runoff volumes.
- Rain Gardens: Stormwater can be diverted into shallow landscaped depressed areas (i.e., rain gardens) where the vegetation filters the water, and it is allowed to soak into the ground. Rain gardens, also known as bioretention systems, come in all shapes and sizes and can be designed to disconnect a variety of impervious surfaces (Figure 7).



Figure 7: Rain garden outside the RCE of Gloucester County office which was designed to disconnect rooftop runoff from the local storm sewer system

• Rainwater Harvesting: Rainwater harvesting includes the use of rain barrels and cisterns (Figures 8a and 8b). These can be placed below downspouts to collect rooftop runoff. The collected water has a variety of uses including watering plants and washing cars. This practice also helps cut down on the use of potable water for nondrinking purposes. It is important to divert the overflow from the rainwater harvesting system to a pervious area.



Figure 8a: Rain barrel used to disconnect a downspout with the overflow going to a flower bed



Figure 8b: A 5,000 gallon cistern used to disconnect the rooftop of the Department of Public Works in Clark Township to harvest rainwater for nonprofit car wash events

Examples of Opportunities in Red Bank Borough

To address the impact of stormwater runoff from impervious surfaces, the next step is to identify opportunities in the municipality for eliminating, reducing, or disconnecting directly connected impervious surfaces. To accomplish this task, an impervious cover reduction action plan should be prepared. Aerial photographs are used to identify sites with impervious surfaces in the municipality that may be suitable for inclusion in the action plan. After sites are identified, site visits are conducted to photo-document all opportunities and evaluate the feasibility of eliminating, reducing, or disconnecting directly connected impervious surfaces. A brief description of each site discussing the existing conditions and recommendations for treatment of the impervious surfaces is developed. After a number of sites have been selected for inclusion in the action plan, concept plans and detailed green infrastructure information sheets are prepared for a selection of representative sites.

For Red Bank Borough, three sites have been included in this assessment. Examples of concept plans and detailed green infrastructure information sheets are provided in Appendix A. The detailed green infrastructure information sheets describe existing conditions and issues, proposed solutions, anticipated benefits, possible funding sources, potential partners and stakeholders, and estimated costs. Additionally, each project has been classified as a mitigation opportunity for recharge potential, total suspended solids removal, and stormwater peak reduction. Finally, these detailed green infrastructure information sheets provide an estimate of gallons of stormwater captured and treated per year by each proposed green infrastructure practice. The concept plans provide an aerial photograph of the site and details of the proposed green infrastructure practices.

Conclusions

Red Bank Borough can reduce flooding and improve its waterways by better managing stormwater runoff from impervious surfaces. This impervious cover assessment is the first step toward better managing stormwater runoff. The next step is to develop an action plan to eliminate, reduce, or disconnect impervious surfaces where possible and practical. Many of the highly effective disconnection practices are inexpensive. The entire community can be engaged in implementing these disconnection practices.

References

Arnold, C.L. Jr. and C.J. Gibbons. 1996. Impervious Surface Coverage The Emergence of a Key Environmental Indicator. *Journal of the American Planning Association* 62(2): 243-258.

Caraco, D., R. Claytor, P. Hinkle, H. Kwon, T. Schueler, C. Swann, S. Vysotsky, and J. Zielinski. 1998. Rapid Watershed Planning Handbook. A Comprehensive Guide for Managing Urbanizing Watersheds. Prepared by Center For Watershed Protection, Ellicott City, MD. Prepared for U.S. Environmental Protection Agency, Office of Wetlands, Oceans and Watersheds and Region V. October 1998.

May, C.W., R.R. Horner, J.R. Karr, B.W. Mar, E.G. Welch. 1997. Effects of Urbanization on Small Streams in the Puget Sound Lowland Ecoregion. *Watershed Protection Techniques* 2(4): 483-493.

Nowak, D. J., and E. J. Greenfield, 2012. Trees and Impervious Cover in the United States. *Landscape and Urban Planning* 107 (2012): 21-30. http://www.nrs.fs.fed.us/pubs/jrnl/2012/nrs 2012 nowak 002.pdf

Rowe, A., 2012. Green Infrastructure Practices: An Introduction to Permeable Pavement. Rutgers NJAES Cooperative Extension, FS1177, pp. 4. http://njaes.rutgers.edu/pubs/publication.asp?pid=FS1177

Schueler, T. 1994. The Importance of Imperviousness. *Watershed Protection Techniques* 1(3): 100-111.

United States Environmental Protection Agency (USEPA), 2013. Watershed Assessment, Tracking, and Environmental Results, New Jersey Water Quality Assessment Report. http://ofmpub.epa.gov/waters10/attains_state.control?p_state=NJ


Appendix A

Concept Plans and Detailed Green Infrastructure Information Sheets

Red Bank Borough Impervious Cover Assessment

Red Bank Primary School, 222 River Street

PROJECT LOCATION:





BIORETENTION SYSTEM: Rain gardens could be installed at the Red Bank Primary School to reduce sediment and nutrient loading to the adjacent Navesink River and increase groundwater recharge. Four opportunities were identified where rain gardens could be installed on the school's property.

EDUCATIONAL PROGRAM: The RCE Water Resources Program's Stormwater Management in Your Schoolyard program can be delivered at Red Bank Primary School to educate the students about stormwater management and engage them in designing and building the bioretention systems.



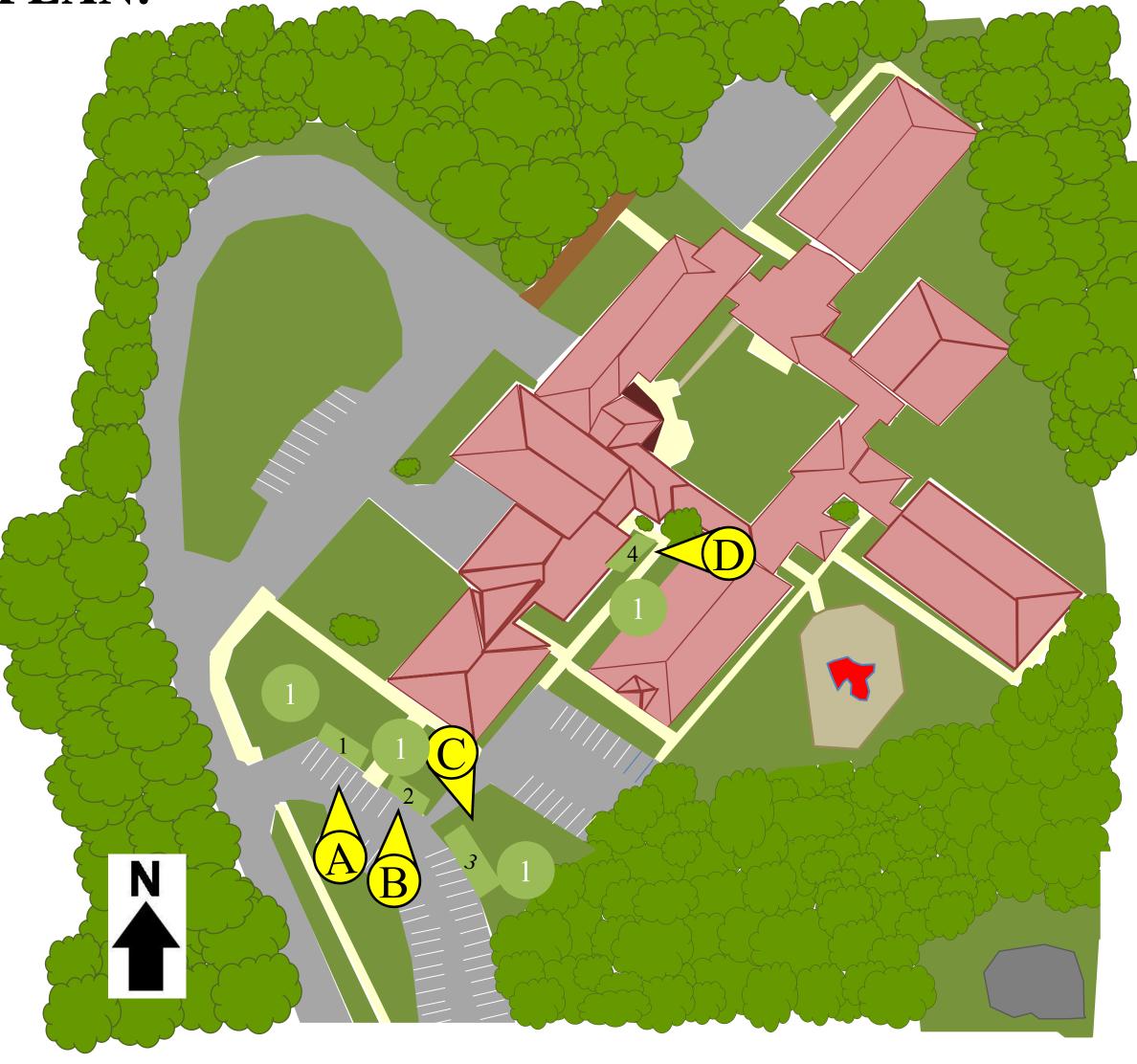









SITE PLAN:









EDUCATIONAL PROGRAM



Red Bank Primary School Green Infrastructure Information Sheet

Location: 222 River Street Red Bank, NJ 07701	Municipality: Red Bank Borough
	Subwatershed: Poricy Brook
Green Infrastructure Description: bioretention system (rain garden)	Targeted Pollutants: total nitrogen (TN), total phosphorus (TP), and total suspended solids (TSS) in surface runoff
Mitigation Opportunities: recharge potential: yes stormwater peak reduction potential: yes total suspended solids removal potential: yes	Stormwater Captured and Treated Per Year: bioretention system # 1: 52,100 gal. bioretention system # 2: 52,100 gal. bioretention system # 3: 62,533 gal. bioretention system # 4: 29,182 gal.

Existing Conditions and Issues:

The parking lot appeared to be in satisfactory condition. Ponding water was noted in the parking lot closest to the Navesink River as well as erosion of the turfgrass around the parking lot. External downspouts were noted on the exterior of the school; some were connected to a storm sewer basin, and some were disconnected and drained onto turfgrass. Also noted during the site assessment were signs on the school buildings indicating the presence of geothermal pipes. A native plant garden was noted within a courtyard at the school.

Proposed Solution(s):

Three areas were identified adjacent to the parking lot closest to the Navesink River where rain gardens could be installed to capture, treat, and infiltrate parking lot runoff. A rain garden could be installed in the courtyard with the native plant garden to capture roof runoff from two downspouts.

Anticipated Benefits:

Since the bioretention systems would be designed to capture, treat, and infiltrate the entire 2-year design storm (3.4 inches of rain over 24 hours), these systems are estimated to achieve a 95% pollutant load reduction for TN, TP, and TSS. A bioretention system would also provide ancillary benefits, such as enhanced wildlife and aesthetic appeal to the local residents of Red Bank Borough.

Rutgers Cooperative Extension could additionally present the *Stormwater Management in Your Schoolyard* program to students and include them in bioretention system planting efforts to enhance the program. This may also be used as a demonstration project for Red Bank Borough's Public Works staff to launch educational programming.

Red Bank Primary School Green Infrastructure Information Sheet

Possible Funding Sources:

mitigation funds from local developers NJDEP grant programs Red Bank Borough local social and community groups

Partners/Stakeholders:

Red Bank Borough local community groups residents students and parents Rutgers Cooperative Extension

Estimated Cost:

Rain garden #1 would need to be approximately 500 square feet. At \$5 per square foot, the estimated cost is \$2,500. Rain garden #2 would need to be approximately 500 square feet. At \$5 per square foot, the estimated cost is \$2,500. Rain garden #3 would need to be approximately 600 square feet. At \$5 per square foot, the estimated cost is \$3,000. Rain garden #4 would need to be approximately 280 square feet. At \$5 per square foot, the estimated cost is \$1,400.

The total cost of the project will be approximately \$9,400.

Red Bank Borough
Impervious Cover Assessment
Marine Park 1 Marine Park

Marine Park, 1 Marine Park

PROJECT LOCATION:

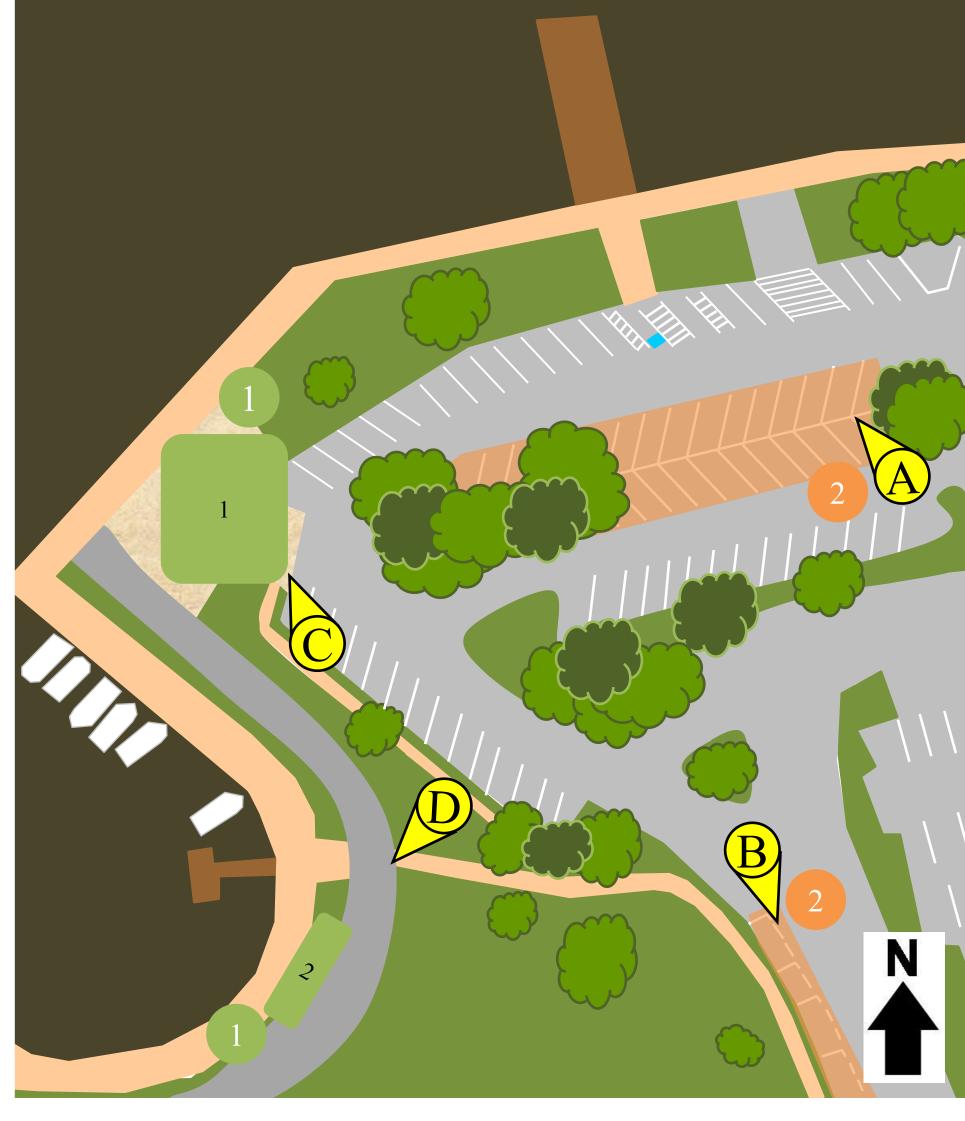








SITE PLAN:

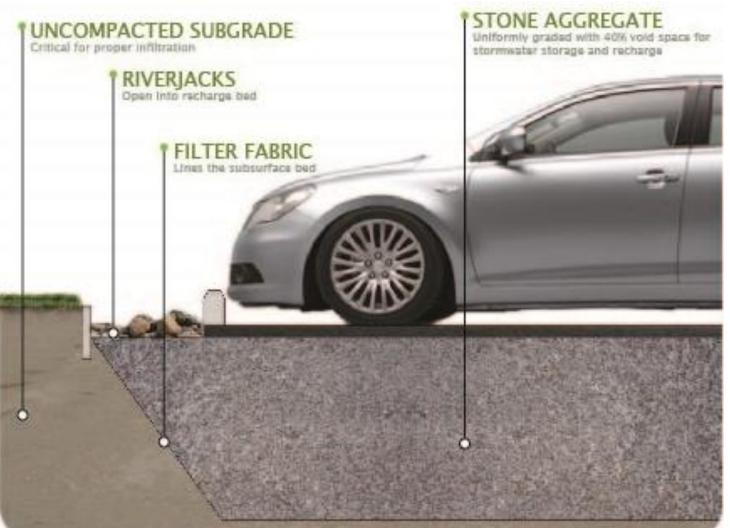




- BIORETENTION SYSTEM: Rain gardens could be installed at Marine Park to reduce sediment and nutrient loading to the Navesink River. Two opportunities were identified where rain gardens could be installed as demonstration projects for the community to see and be inspired to do at home.
- POROUS PAVEMENT: Porous pavement promotes groundwater recharge and filters stormwater. The parking spots could be replaced with porous pavement.



POROUS PAVEMENT





BIORETENTION SYSTEM





Marine Park Green Infrastructure Information Sheet

Location: 1 Marine Park Red Bank, NJ 07701	Municipality: Red Bank Borough
	Subwatershed: Navesink River
Green Infrastructure Description: bioretention system (rain garden) porous pavement	Targeted Pollutants: total nitrogen (TN), total phosphorus (TP), and total suspended solids (TSS) in surface runoff
Mitigation Opportunities: recharge potential: yes stormwater peak reduction potential: yes total suspended solids removal potential: yes	Stormwater Captured and Treated Per Year: porous pavement # 1: 291,820 gal. porous pavement # 2: 167,796 gal. bioretention system # 1: 104,221 gal. bioretention system # 2: 46,900 gal.

Existing Conditions and Issues:

This site consists of public parking, marine parking, and community gathering areas. The parking lot drains to catch basins. The parking areas appeared to be in relatively good condition. There was pooling water identified at the northwest corner of the lot. Noticeable areas of erosion were seen throughout the turfgrass areas of the park.

Proposed Solution(s):

To reduce the amount of stormwater draining to the catch basins and remediate the area of pooling water, porous pavement can be used to replace public parking spaces. Demonstration rain gardens could be installed to capture, treat, and infiltrate runoff in the areas where erosion was identified within the turfgrass of the park.

Anticipated Benefits:

Since the bioretention systems would be designed to capture, treat, and infiltrate the entire 2-year design storm (3.4 inches of rain over 24 hours), these systems are estimated to achieve a 95% pollutant load reduction for TN, TP, and TSS. A bioretention system would also provide ancillary benefits, such as enhanced wildlife and aesthetic appeal to the local residents of Red Bank Borough.

Porous pavement allows stormwater to infiltrate through to soil layers which will promote groundwater recharge as well as intercept and filter stormwater runoff. The porous pavement system will achieve the same level of pollutant load reduction for TN, TP, and TSS as the bioretention system.

Marine Park Green Infrastructure Information Sheet

Possible Funding Sources:

mitigation funds from local developers NJDEP grant programs Red Bank Borough local social and community groups

Partners/Stakeholders:

Red Bank Borough local community groups Rutgers Cooperative Extension

Estimated Cost:

The porous asphalt section #1 would cover approximately 2,000 square feet and have a 2-foot stone reservoir under the surface. At \$25 per square foot, the estimated cost of the porous asphalt system would be \$50,000. The porous asphalt section #2 would cover 1,150 square feet and have a 2-foot stone reservoir under the surface. At \$25 per square foot, the estimated cost of the porous asphalt system would be \$28,750.

Rain garden #1 would need to be approximately 1,000 square feet. At \$5 per square foot, the estimated cost is \$5,000. Rain garden #2 would need to be approximately 450 square feet. At \$5 per square foot, the estimated cost is \$2,250.

The total cost of the project will be approximately \$86,000.

Red Bank Borough

Impervious Cover Assessment

Red Bank Public Library, 84 West Front Street

PROJECT LOCATION:



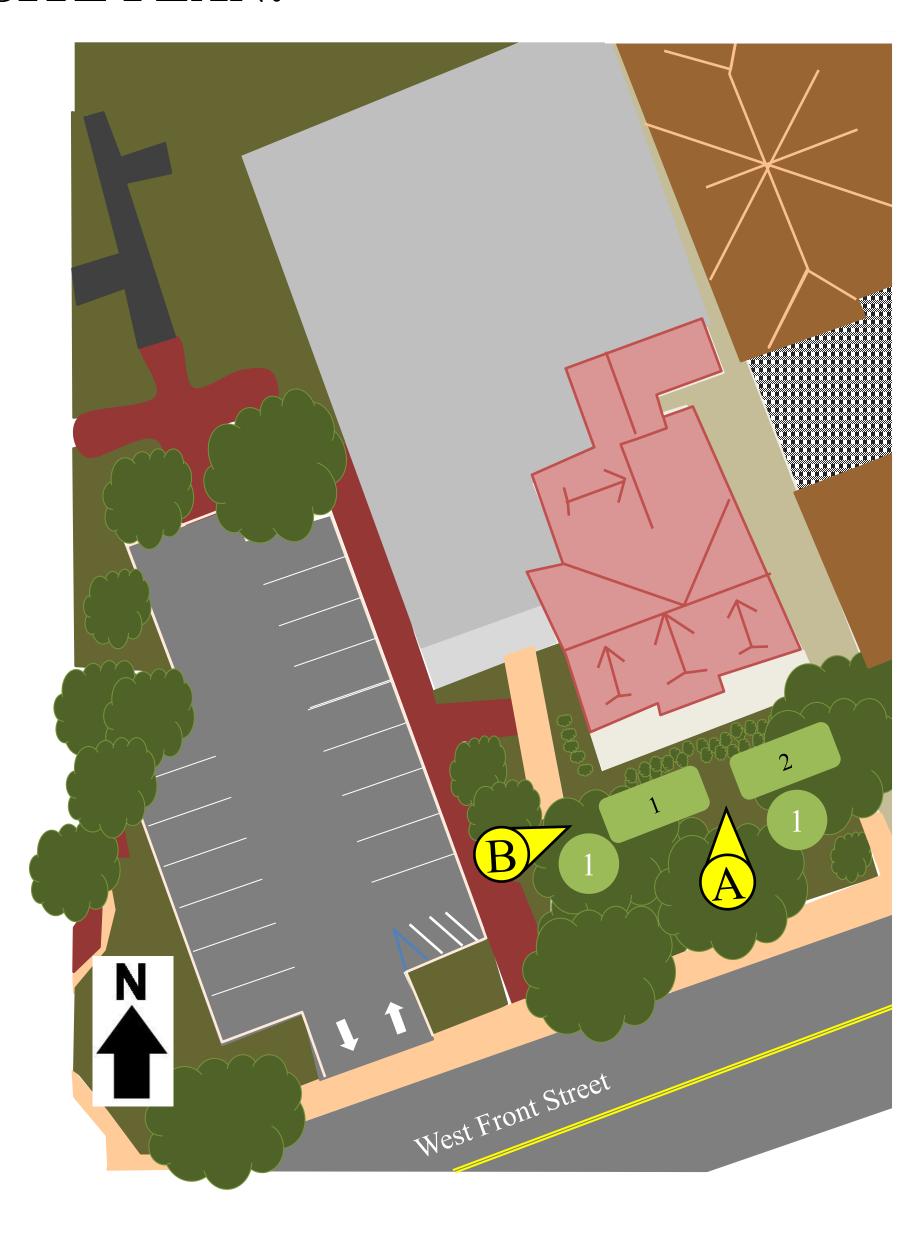
BIORETENTION SYSTEM: Rain gardens can be used to reduce sediment and nutrient loading to the Navesink River and increase groundwater recharge. Two rain gardens can be installed in front of the library to capture, treat, and infiltrate runoff from the downspouts in front of the building.

EDUCATIONAL PROGRAM: The RCE Water Resources Program's *Stormwater Management* in *Your Backyard* program can be delivered at the Red Bank Public Library to educate the community about stormwater management and engage them in designing and building the bioretention systems.

BIORETENTION SYSTEM



SITE PLAN:











EDUCATIONAL PROGRAM





Red Bank Public Library Green Infrastructure Information Sheet

Location: 84 West Front Street Red Bank, NJ 07701	Municipality: Red Bank Borough
	Subwatershed: Navesink River
Green Infrastructure Description: bioretention system (rain garden)	Targeted Pollutants: total nitrogen (TN), total phosphorus (TP), and total suspended solids (TSS) in surface runoff
Mitigation Opportunities: recharge potential: yes stormwater peak reduction potential: yes total suspended solids removal potential: yes	Stormwater Captured and Treated Per Year: bioretention system # 1: 15,633 gal. bioretention system # 2: 15,633 gal.

Existing Conditions and Issues:

The parking lot appeared to be in satisfactory condition. External downspouts are present around the perimeter of the library. During the site assessment it was noted that the landscaping beds in front of the library consisted of native plants.

Proposed Solution(s):

Two areas were identified in front of the library where rain gardens could be installed to capture, treat, and infiltrate roof runoff by expanding the existing native plant beds.

Anticipated Benefits:

Since the bioretention systems would be designed to capture, treat, and infiltrate the entire 2-year design storm (3.4 inches of rain over 24 hours), these systems are estimated to achieve a 95% pollutant load reduction for TN, TP, and TSS. A bioretention system would also provide ancillary benefits, such as enhanced wildlife and aesthetic appeal to the local residents of Red Bank Borough.

Rutgers Cooperative Extension could additionally present the *Stormwater Management in Your Backyard* program to community members and include them in bioretention system planting efforts to enhance the program. This may also be used as a demonstration project for Red Bank Borough's Public Works staff to launch educational programming.

Possible Funding Sources:

mitigation funds from local developers NJDEP grant programs Red Bank Borough local social and community groups patrons

Red Bank Public Library Green Infrastructure Information Sheet

Partners/Stakeholders:

Red Bank Borough local community groups residents and patrons students and parents Rutgers Cooperative Extension

Estimated Cost:

Rain garden #1 would need to be approximately 150 square feet. At \$5 per square foot, the estimated cost is \$750 for the rain garden. Rain garden #2 would need to be approximately 150 square feet. At \$5 per square foot, the estimated cost is \$750 for the rain garden.

The total cost to install both rain gardens would be approximately \$1,500.